03557893 11/18/2016 08:47 AM RF: \$0.00 DF: \$0.00 Page: 1 of 7 Electronically recorded in Boulder County Colorado. Recorded as received.

WARRANTY DEED


(Statutory Form, C.R.S. § 38-30-113)

Grantor, Jeremy W. Barnes, of the County of Bould and State of Twenty-Nine, Four Hundred Four and no/100 (\$529,404.00), in hand paid, hereby sell and convey to Grantee, County of Boulder, a Body Corporate and Politic, whose legal address is P. O. Box 471, Boulder, CO 80306, County of Boulder, and State of Colorado, the following real property in the County of Boulder, State of Colorado, to wit:

SEE <u>EXHIBIT A</u> ATTACHED HERETO AND INCORPORATED HEREIN BY THIS REFERENCE,

also known as: 8531 North Foothills Highway, Boulder, Colorado 80302, with all its appurtenances, and warrants the title to the same.

This property shall be subject to the restrictions listed in <u>EXHIBIT B</u>, attached hereto and made a part hereof by this reference.



The foregoing instrument was acknowledged before me this 17th day of November 2016, by Jeremy W. Barnes.

Witness my hand and official seal.

(SEAL)




EXHIBIT A

A TRACT OF LAND LOCATED IN THE NORTHEAST QUARTER OF THE NORTHEAST QUARTER OF SECTION 24, AND THE SOUTHEAST QUARTER OF THE SOUTHEAST QUARTER OF SECTION 13, TOWNSHIP 2 NORTH, RANGE 71 WEST OF THE SIXTH PRINCIPAL MERIDIAN, COUNTY OF BOULDER, STATE OF COLORADO, DESCRIBED AS FOLLOWS:

COMMENCING AT A POINT FROM WHICH THE SOUTH QUARTER CORNER OF SAID SECTION 13 BEARS SOUTH 68 DEGREES 53 MINUTES 35 SECONDS WEST, 2569.80 FEET; THENCE SOUTH 00 DEGREES 43 MINUTES 00 SECONDS EAST 131.53 FEET; THENCE SOUTH 00 DEGREES 09 MINUTES 00 SECONDS WEST, 172.27 FEET; THENCE SOUTH 00 DEGREES 34 MINUTES 50 SECONDS WEST 257.73 FEET; THENCE SOUTH 00 DEGREES 41 MINUTES 10 SECONDS WEST, 300.69 FEET; THENCE SOUTH 00 DEGREES 00 MINUTES 10 SECONDS WEST, 113.50 FEET TO THE TRUE POINT OF BEGINNING; THENCE SOUTH 88 DEGREES 47 MINUTES 50 SECONDS EAST, 246.00 FEET; THENCE SOUTH 00 DEGREES 34 MINUTES 30 SECONDS WEST, 379.51; THENCE NORTH 88 DEGREES 47 MINUTES 50 SECONDS WEST, 379.51; THENCE NORTH 88 DEGREES 47 MINUTES 50 SECONDS WEST, 242.13 FEET; THENCE NORTH 00 DEGREES 00 MINUTES 10 SECONDS EAST, 379.57 FEET TO THE TRUE POINT OF BEGINNING; EXCEPT ANY PORTION LYING WITHIN COLORADO STATE HIGHWAY 7.

EXHIBIT B

In reference to the property described in Exhibit A to the attached Warranty Deed ("Property") from Jeremy W. Barnes participating in the federally-assisted acquisition project (the "Grantor"), and the County of Boulder, (the "Grantee" or the "County"), its successors and assigns, the undersigned Parties agree as follows:

Recitals

- A. The Robert T. Stafford Disaster Relief and Emergency Assistance Act, ("The Stafford Act"), 42 U.S.C. § 5121 et seq., identifies the use of disaster relief funds under § 5170c, Hazard Mitigation Grant Program, including the acquisition and relocation of structures in the floodplain;
- B. The mitigation grant program provides a process for a local government, through the State, to apply for federal funds for mitigation assistance to acquire interests in property, including the purchase of structures in the floodplain, to demolish and/or remove the structures, and to maintain the use of the Property as open space in perpetuity;
- C. The State of Colorado has applied for and been awarded such funding from the Department of Homeland Security, Federal Emergency Management Agency and has entered into a mitigation grant program Grant Agreement with FEMA which is incorporated herein by reference; making it a mitigation grant program grantee;
- D. The Property is located in Boulder County, and the County participates in the National Flood Insurance Program and is in good standing with NFIP as of the date of the Deed;
- E. The County, acting by and through the Boulder County Board of County Commissioners, has applied for and been awarded federal funds pursuant to an agreement with the State of Colorado dated August 13, 2015 ("State-Local Agreement"), and herein incorporated by reference, making it a mitigation grant program subgrantee;
- F. The terms of the mitigation grant program statutory authorities, Federal program requirements consistent with 44 C.F.R. Part 80, the Grant Agreement, and the State-Local Agreement require that the Grantee agree to conditions that restrict the use of the land to open space in perpetuity in order to protect and preserve natural floodplain values;

Now, therefore, the grant is made subject to the following terms and conditions:

- 1. Terms. Pursuant to the terms of the Hazard Mitigation Grant Program statutory authorities, Federal program requirements consistent with 44 C.F.R. Part 80, the Grant Agreement, and the State-Local Agreement, the following conditions and restrictions shall apply in perpetuity to the Property described in the attached deed and acquired by the Grantee pursuant to FEMA program requirements concerning the acquisition of property for open space:
 - a. Compatible uses. The Property shall be dedicated and maintained in perpetuity as open space for the conservation of natural floodplain functions. Such uses may include: parks for outdoor recreational activities; wetlands management; nature reserves; cultivation; grazing; camping (except where adequate warning time is not available to allow evacuation); unimproved, unpaved

parking lots; buffer zones; and other uses consistent with FEMA guidance for open space acquisition, Hazard Mitigation Assistance, Requirements for Property Acquisition and Relocation for Open Space.

- b. Structures. No new structures or improvements shall be erected on the Property other than:
 - i. A public facility that is open on all sides and functionally related to a designated open space or recreational use;
 - ii. A public rest room; or
 - iii. A structure that is compatible with open space and conserves the natural function of the floodplain, including the uses described in Paragraph 1.a., above, and approved by the FEMA Administrator in writing before construction of the structure begins.

Any improvements on the Property shall be in accordance with proper floodplain management policies and practices. Structures built on the Property according to paragraph b. of this section shall be floodproofed or elevated to at least the base flood level plus 1 foot of freeboard, or greater, if required by FEMA, or if required by any State, Tribal, or local ordinance, and in accordance with criteria established by the FEMA Administrator.


- c. Disaster Assistance and Flood Insurance. No Federal entity or source may provide disaster assistance for any purpose with respect to the Property, nor may any application for such assistance be made to any Federal entity or source. The Property is not eligible for coverage under the NFIP for damage to structures on the property occurring after the date of the property settlement, except for pre-existing structures being relocated off the property as a result of the project.
- d. Transfer. The Grantee, including successors in interest, shall convey any interest in the Property only if the FEMA Regional Administrator, through the State, gives prior written approval of the transferee in accordance with this paragraph.
 - i. The request by the Grantee, through the State, to the FEMA Regional Administrator must include a signed statement from the proposed transferee that it acknowledges and agrees to be bound by the terms of this section, and documentation of its status as a qualified conservation organization if applicable.
 - ii. The Grantee may convey a property interest only to a public entity or to a qualified conservation organization. However, the Grantee may convey an easement or lease to a private individual or entity for purposes compatible with the uses described in paragraph (a), of this section, with the prior approval of the FEMA Regional Administrator, and so long as the conveyance does not include authority to control and enforce the terms and conditions of this section.
 - iii. If title to the Property is transferred to a public entity other than one with a conservation mission, it must be conveyed subject to a conservation casement that shall be recorded with the deed and shall incorporate all terms and conditions set forth in this section, including the easement holder's responsibility to enforce the easement. This shall be accomplished by one of the following means:
 - a) The Grantee shall convey, in accordance with this paragraph, a conservation easement to an entity other than the title holder, which shall be recorded with the deed, or

- b) At the time of title transfer, the Grantee shall retain such conservation easement, and record it with the deed.
- iv. Conveyance of any property interest must reference and incorporate the original deed restrictions providing notice of the conditions in this section and must incorporate a provision for the property interest to revert to the State, Tribe, or local government in the event that the transferee ceases to exist or loses its eligible status under this section.
- 2. Inspection. FEMA, its representatives and assigns including the state or tribe shall have the right to enter upon the Property, at reasonable times and with reasonable notice, for the purpose of inspecting the Property to ensure compliance with the terms of this part, the Property conveyance and of the grant award.
- 3. Monitoring and Reporting. Every three years on September 30, the Grantee (mitigation grant program subgrantee), in coordination with any current successor in interest, shall submit through the State to the FEMA Regional Administrator a report certifying that the Grantee has inspected the Property within the month preceding the report, and that the Property continues to be maintained consistent with the provisions of 44 C.F.R. Part 80, the property conveyance, and the grant award.
- 4. Enforcement. The Grantee (mitigation grant program subgrantee), the State, FEMA, and their respective representatives, successors and assigns, are responsible for taking measures to bring the Property back into compliance if the Property is not maintained according to the terms of 44 C.F.R. Part 80, the property conveyance, and the grant award. The relative rights and responsibilities of FEMA, the State, the Grantee, and subsequent holders of the property interest at the time of enforcement, shall include the following:
 - a. The State will notify the Grantee and any current holder of the property interest in writing and advise them that they have 60 days to correct the violation.
 - i. If the Grantee or any current holder of the property interest fails to demonstrate a good faith effort to come into compliance with the terms of the grant within the 60-day period, the State shall enforce the terms of the grant by taking any measures it deems appropriate, including but not limited to bringing an action at law or in equity in a court of competent jurisdiction.
 - ii. FEMA, its representatives, and assignees may enforce the terms of the grant by taking any measures it deems appropriate, including but not limited to 1 or more of the following:
 - a) Withholding FEMA mitigation awards or assistance from the State or Tribe, and Grantee; and current holder of the property interest.
 - b) Requiring transfer of title. The Grantee or the current holder of the property interest shall bear the costs of bringing the Property back into compliance with the terms of the grant; or
 - c) Bringing an action at law or in equity in a court of competent jurisdiction against any or all of the following parties: the State, the Tribe, the local community, and their respective successors.

- 6 of 7
- 5 Amendment. This agreement may be amended upon signatures of FEMA, the State, and the Grantee only to the extent that such amendment does not affect the fundamental and statutory purposes underlying the agreement.
- 6. Severability. Should any provision of this grant or the application thereof to any person or circumstance be found to be invalid or unenforceable, the rest and remainder of the provisions of this grant and their application shall not be affected and shall remain valid and enforceable.

[Signed by Grantor(s) and Grantee, withe sses and notarization in accordance with local law.]


[Signature Page to Follow]



STATE OF COLORADO

COUNTY OF BOULDER

The foregoing instrument was acknowledged before me this 17th day of November 2016, by Jeremy W. Barnes.



The foregoing instrument was acknowledged before me this 17th day of November 2016, by Greg Jackson, on behalf of Boulder County.

Witness my hand and officia ANGIE MANSFIELD NOTAPERANDIC STATE OF COLORADO NOTARY ID 20134015234	I seal.
MY COMMISSION EXPIRES 03/01/2017 My commission expires: 3/1	Notary Public